

CHANDLER HEIGHTS ROAD from GILBERT ROAD TO VAL VISTA DRIVE

CITY PROJECT NO. ST1804.401 FEDERAL PROJECT NO. CHN0224D ADOT PROJECT NO. T020301C

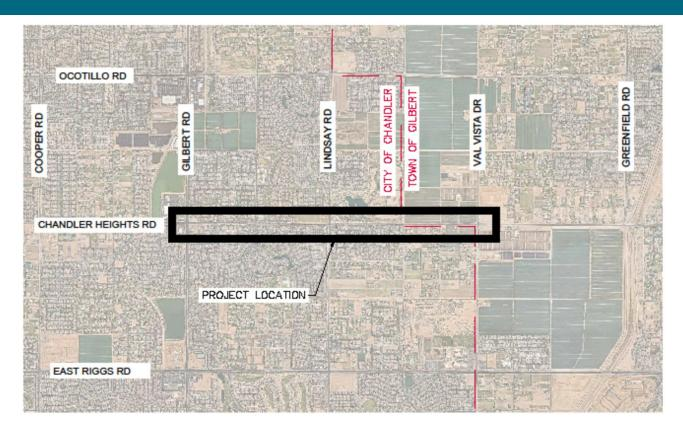
Agenda

- Welcome and Opening Comments
- Project Team Introductions
- Project Overview
- Project Communications
- Next Steps
- Open House



Project Limits

Chandler Heights Road Improvements



Proposed Improvements

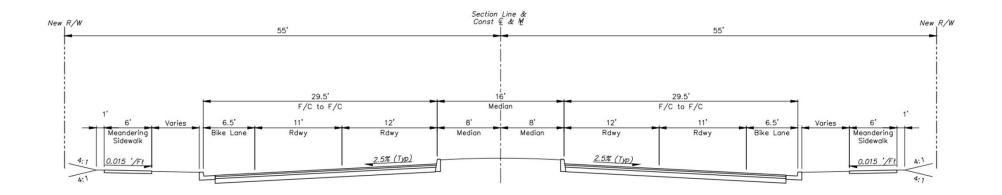
Chandler Heights Road Improvements

- Four vehicular travel lanes (two lanes in each direction)
- On street bike lanes
- Raised medians
- Curb and gutter
- Sidewalk
- ADA (Americans with Disabilities Act) ramp upgrades
- Drainage improvements
- Traffic signal upgrades at Lindsay Road and Chandler Heights Road

- Landscaping
- Striping and signing improvements
- Pavement improvements
- Street lighting improvements
- Right-of-way and easement acquisition
- RWCD improvements & SRP 12kV Overhead Power Underground Conversion

Gilbert Road to Val Vista Drive

Proposed Typical Section



Proposed Conditions - Typical Section

Project Overview

- Existing Conditions from Gilbert Road to White Place
 - Roadway is built to ultimate width
- Existing Conditions from White Place to Lindsay Road
 - North side of road is not improved
 - South side of road is built to ultimate width
- Existing Conditions from Lindsay Rd to 148th Street
 - Roadway is built to ultimate width, median improvements to be added
- Existing Conditions from 148th Street to Val Vista Drive
 - Roadway is one lane in each direction, not improved

Project Funding

- Project is utilizing Federal funding for construction
- Project must comply with FHWA and ADOT guidelines
 - Right-of-way discussions after environmental clearance

Next Steps

- City Transportation Commission
 - Spring 2019
- City Council Meeting
 - Spring 2019
- Environmental Investigation Underway
 - Clearance May 2019
- Right-of-Way Acquisition Process:
 - Starts May 2019 (after environmental clearance)
- Construction Begins
 - Fall 2023 (if additional grant funds are approved, Summer 2020)

Kimley » Horn

Gilbert Road to Val Vista Drive

New Right of Way

- All new right-of-way and easements will be purchased
- City right-of-way acquisition process
 - Title reports, legal descriptions and appraisals are completed
 - Offers are presented and discussed with owners

Traffic Projections for Roadway Design

- Design for 20 years in the future
- Roadway to be open in 2024 (if additional grant funds are approved, 2021) – use 2040 projections
- Consistent w/ City Transportation Master Plan (see City Website)



2040 Traffic Projection Considerations

- Existing traffic counts
- 2040 predicted population
- 2040 predicted employment





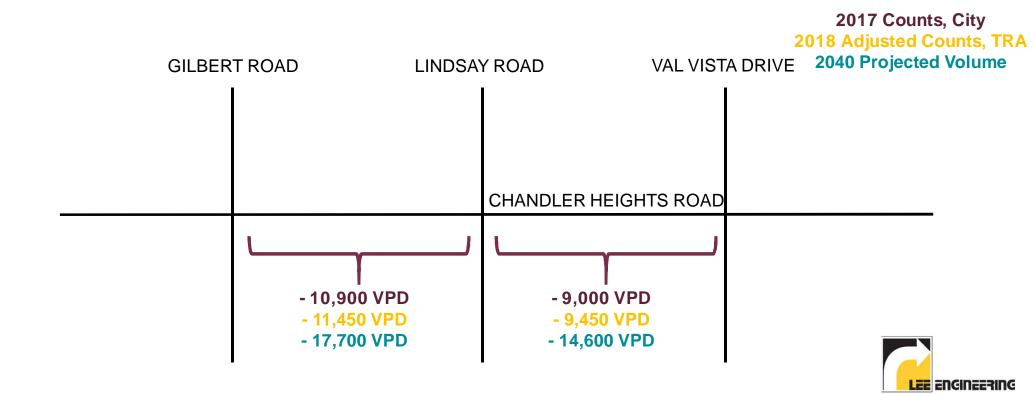
Projected Volumes

Chandler Planning Level Capacity Level of Service D

- Level of Service D: limit of acceptable operation (delay-based)
- 2-lane capacity: 12,200 15,300 vehicles/day
- This is the maximum volume that can be safely and efficiently accommodated
- 4-lane roadway is needed when the 2-lane capacity is exceeded



Projected Volumes



Gilbert Road to Val Vista Drive

Kimley»Horn

Thank you for coming! Any questions?